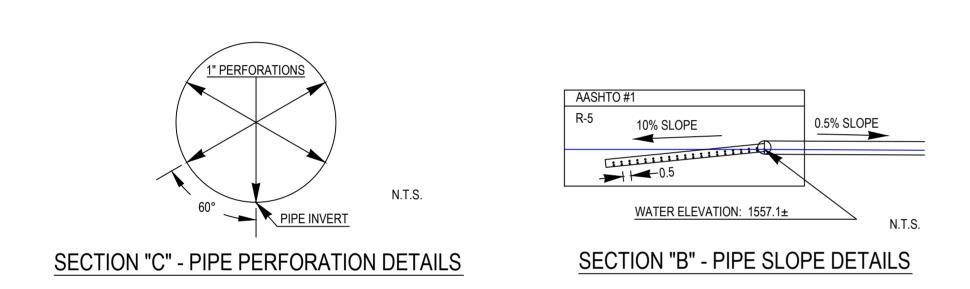
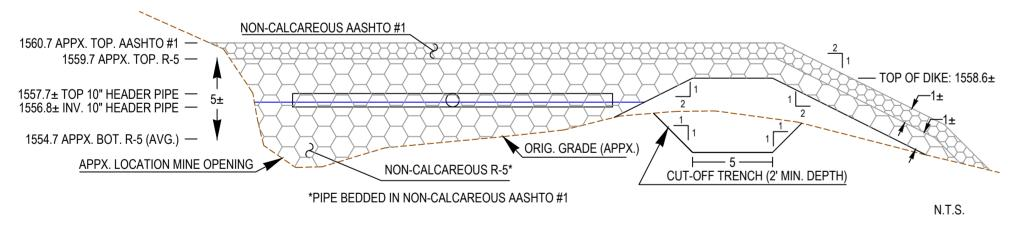
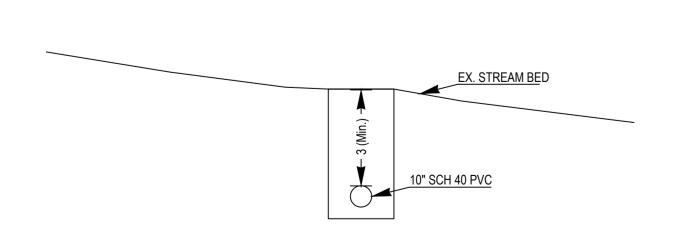


DISCHARGE COLLECTION SYSTEM

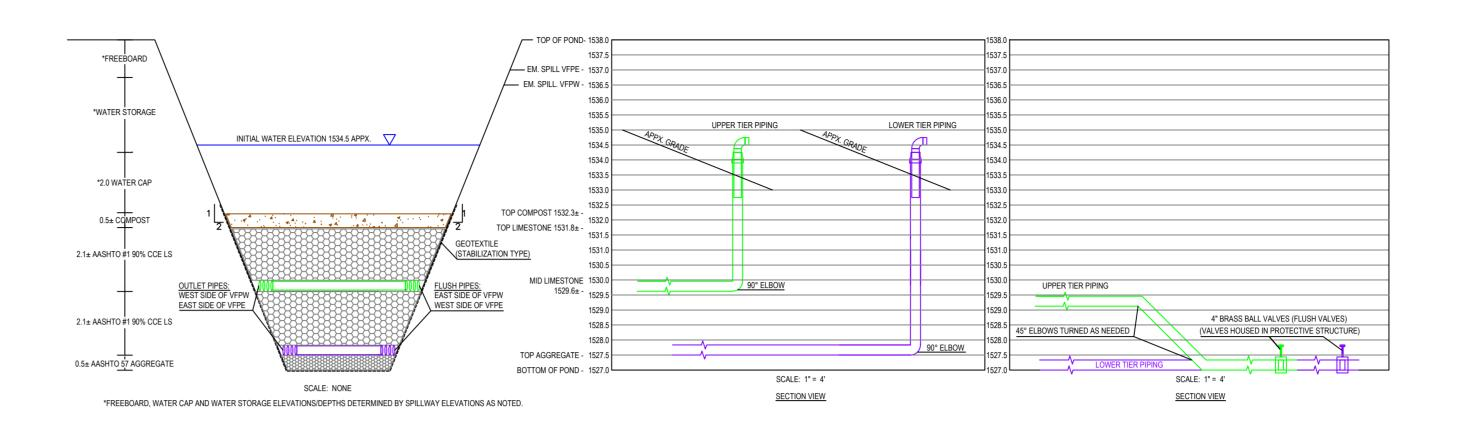




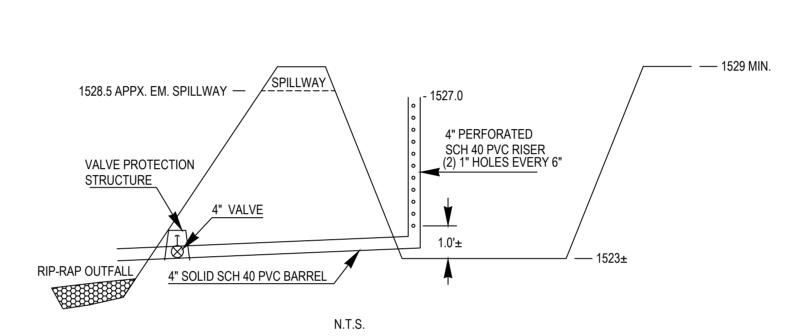
SECTION "A" - PROFILE VIEW



PIPE CROSSING BELOW UNNAMED TRIBUTARY TYPICAL

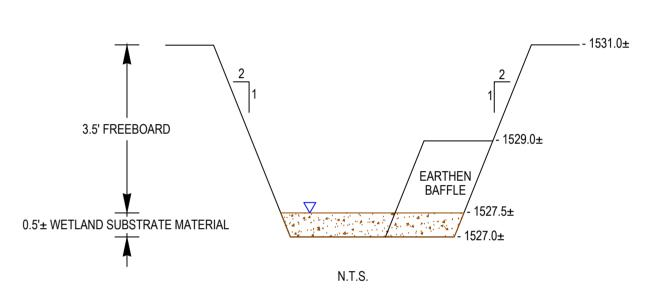


OUTLET RISER SECTION



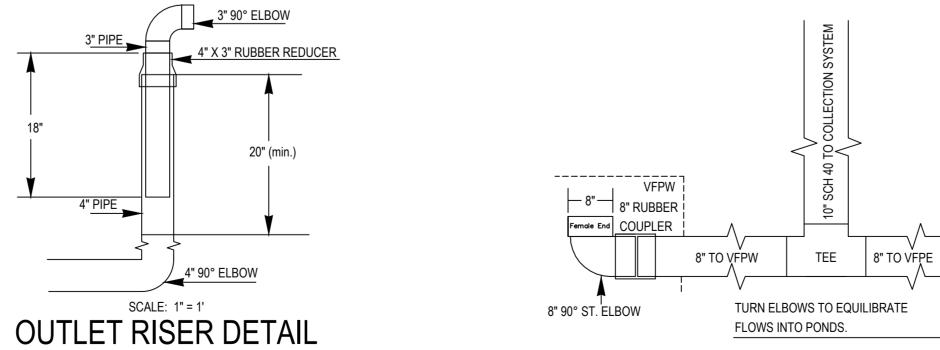
VERTICAL FLOW POND SECTION

4" DRAW DOWN DEVICE SECTION - FLUSH POND



FLUSH SYSTEM SECTION

WETLAND SECTION



VFP INLET CONTROL DETAILS

į VFPE

8" RUBBER COUPLER

Notes:
As-Built EDM survey by Earthtech, Inc., Johnstown, PA with additional information from
site inspections provided by BioMost, Inc. and Amerikohl Mining, Inc.
Water surface areas and elevations subject to change based on passive component
permeability and/or spillway outlet conditions.
As-Built survey is a reasonable representation of field conditions

All dimensions are in feet unless otherwise noted.

PREPARED BY SHAUN L. BUSLER		SHEET 2 OF 2
AND PREPARED BY	REVIEWED BY	AS-BUILT PLANS PASSIVE TREATMENT SYSTEM
		LAUREL RUN HEADWATERS RESTORATION Blacklick Creek Watershed Association
		in cooperation with Stream Restoration Incorporated (PA Non-Profit) Center and Brushvalley Twps., Indiana Co., PA Scale: 1" = 30' Date: 6/2001 BioMost, Inc., Cranberry Twp., PA